Green Infrastructure Planning

In Metro Kansas City





REGIONAL VISION & GOALS

Greater Kansas City is a region of opportunity. Its robust economy, healthy environment and social capacity support the creativity, diversity and resilience of its people, places and communities.

PEOPLE



SUCCESSFUL PEOPLE



ENGAGED PEOPLE



HEALTHY PEOPLE

PLACES



VIBRANT PLACES



CONNECTED PLACES



GREEN PLACES

COMMUNITIES



STRONG COMMUNITIES

RTP2050 INTERIM POLICY FRAMEWORK



ECONOMIC VITALITY



CENTERS & CORRIDORS FOCUS



EQUITY



TRANSPORTATION CHOICES



SAFETY & SECURITY



SYSTEM CONDITION



SYSTEM PERFORMANCE



PUBLIC HEALTH



ENVIRONMENT



CLIMATE/ENERGY



DATA & TECHNOLOGY



FISCAL SUSTAINABILITY

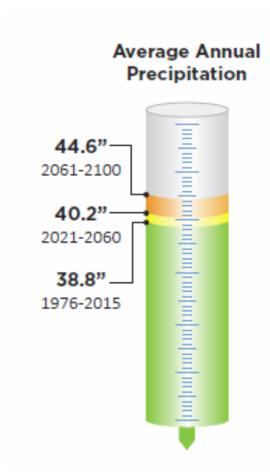


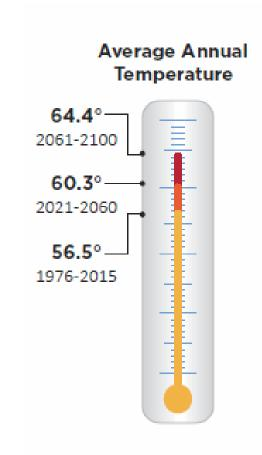
Environmental/ Transportation Policy Goals

Climate Resilience

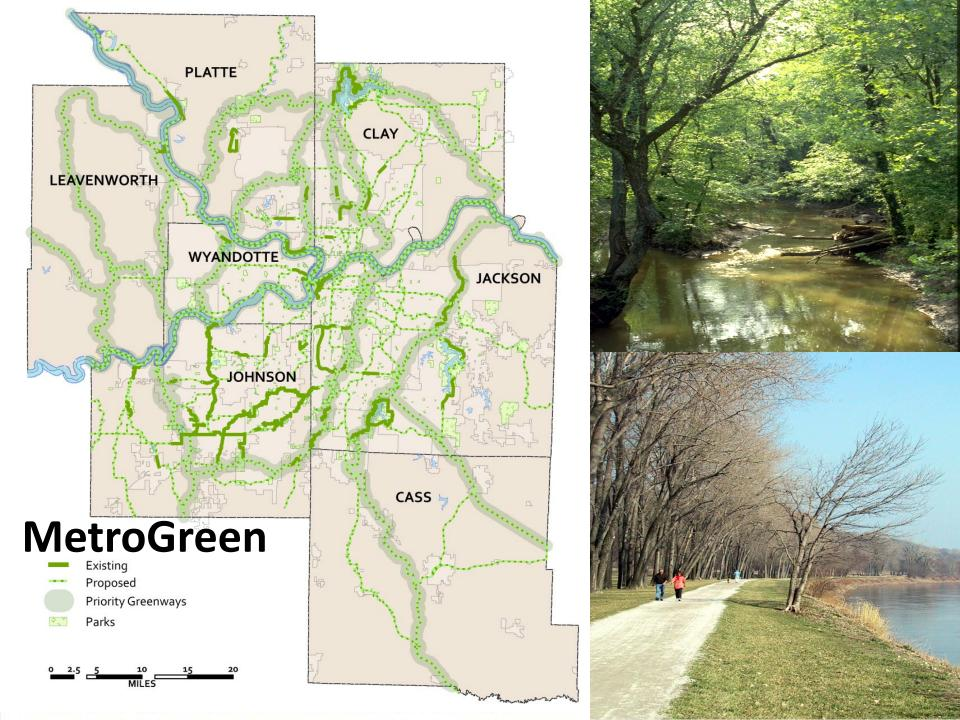


Downscale projections for metro KC













Stormwater Planning





Green and Complete Streets



Green and Complete Streets



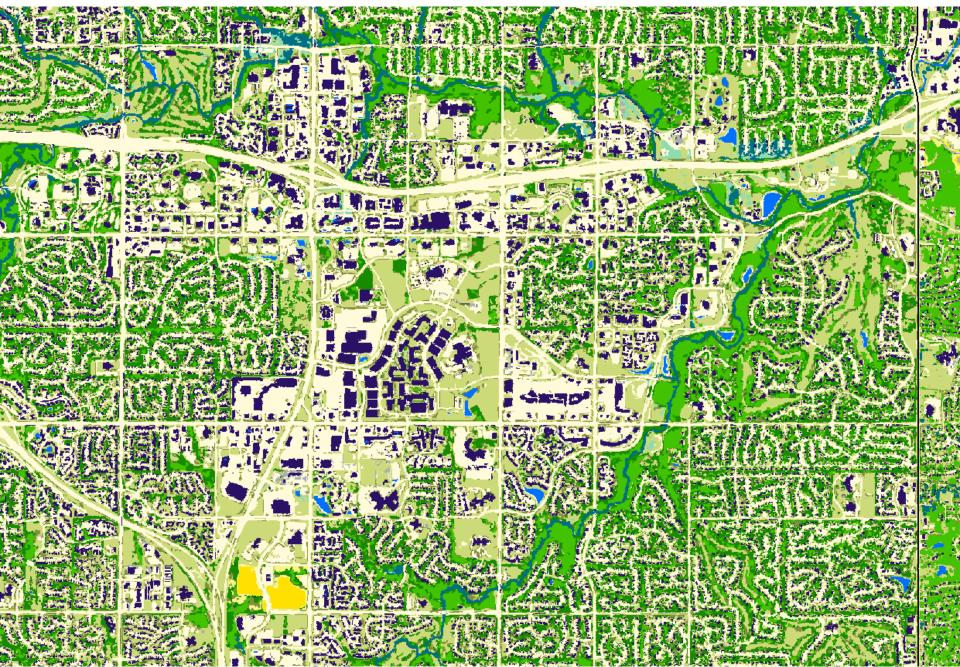








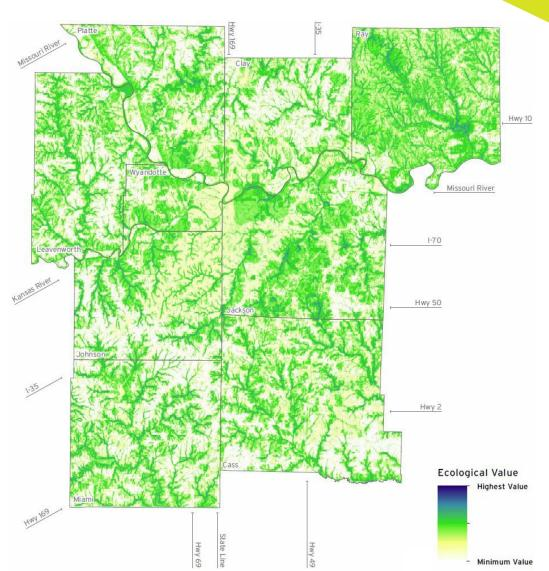
Green infrastructure framework



Atlas:

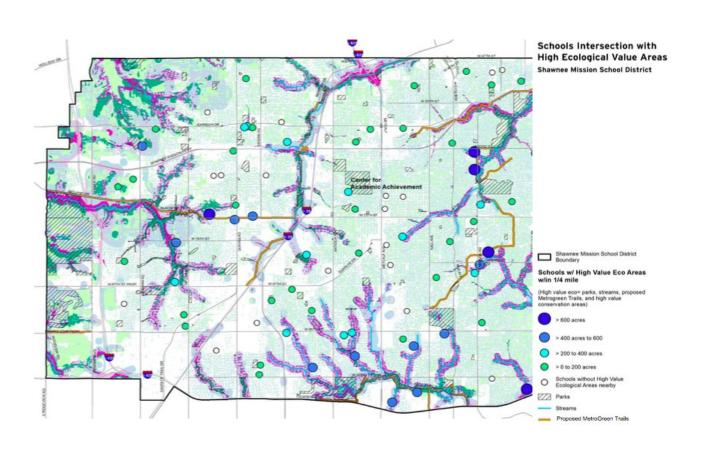
Priority Areas

Identifies regional priority watershed-scale areas





Green Infrastructure Playbook



Green Infrastructure Playbook SM School District Center for Academic Achievement





Adaptive Land Management A common language

An ongoing process of discovery and learning
Suggests how to manage the unpredictable extremes
of nature – which we have experienced

Tools

Specific guidance posted in workstations

Connection to mutually supportive partnerships

County and municipal governments share expertise

Training ground for district crews and partners





June 2018 | The Results









